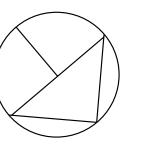


**CONSULTANTS LTD.** 2221 Gordon Ave., West Vancouver, B.C., Canada, V7V 1W2 Tel: 604-926-1696 Fax: 604-926-1629

COPYRIGHT RESERVED
This plan and design are, and at all times remain the exclusive property of the landscape architect/designer and cannot be used or reproduced without written consent. Written dimensions shall have precedence over scaled dimensions. Contractors shall verify and be responsible for all dimensions and conditions on the job and this office shall be informed of any variations from the dimensions and conditions shown on the drawing.

Project:

# 4710 SOUTH PICCADILLY RD. WEST VANCOUVER



#### **GENERAL LANDSCAPING NOTES**

1. VERIFY ALL DIMENSIONS AND ELEVATIONS ON SITE BEFORE CONSTRUCTION. REPORT ANY DISCREPANCIES/OMISSIONS TO LANDSCAPE ARCHITECT.

2. LAYOUT TO BE APPROVED BEFORE CONSTRUCTION BY LANDSCAPE ARCHITECT. 3. MINIMUM STANDARDS OF ALL LANDSCAPE CONSTRUCTION TO MEET BCSLA/BCNTA STANDARDS.

4. ALL DRAINAGE TO BE AWAY FROM BUILDING, APPROX. 2% SLOPE.

5. ALL WALKWAYS AND PAVED AREAS TO BE SLOPED FOR DRAINAGE. APPROX. 2%.

6. ALL WALLS TO BE 8" IN THICKNESS UNLESS OTHERWISE SPECIFIED. 7. REMOVAL OF ANY TREES IS SUBJECT TO MUNICIPAL APPROVAL.

8. ALL DIMENSIONS AND ELEVATIONS SHOWN ARE IN FEET/INCHES.

9. PERIMETER OF ALL BUILDINGS TO BE BORDERED WITH A MINIMUM 12"+ WIDTH OF GRAVEL OVER APPROPRIATE FOUNDATION DRAINAGE.

#### **GENERAL PLANTING NOTES**

1. PLANTS IN THIS PLANT LIST ARE SPECIFIED ACCORDING TO THE LANDSCAPE CANADA GUIDE SPECIFICATION FOR NURSERY STOCK AND THE BLANTS STANDARD FOR CONTAINER GROWN PLANTS.

2. STAKE ALL TREES SECURLY.

3. MINIMUM SOIL DEPTHS TO BE: 6" IN LAWN AREAS; 8" IN GROUND COVER AREAS; 12" IN SHRUB AREAS; AND ONE CUBIC YARD PER

4. SCARIFY NEW SOIL INTO EXISTING SOIL. 5. ALL SOD IS TO BE UNNETTED.

6. ALL SPECIFIED PLANT MATERIAL IS NOT GUARANTEED TO BE TOTALLY WINTER HARDY.

DRAWING ISSUES:

TREE ROOT BALL.

 Design Concept 2. LCAC Revisions 3. LCAC Revisions

16 Aug 2011 20 Jan 2012

5 Dec 2012

#### LANDSCAPE **PLAN**

Sheet:

#### SITE PLAN

Date: 11 Dec 2012 | Rev: 1

Job No: 2011-20

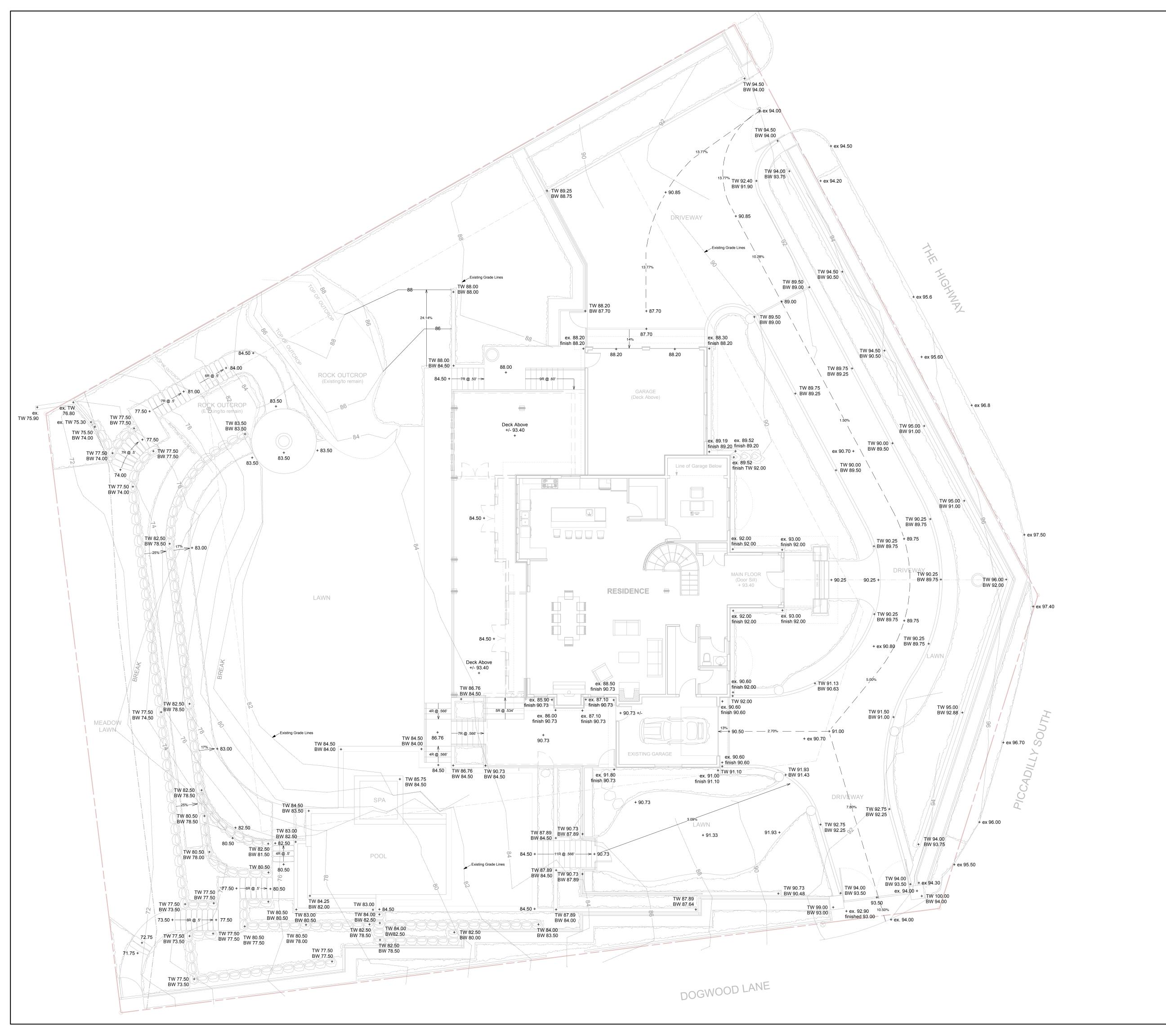
Drawn: KAS

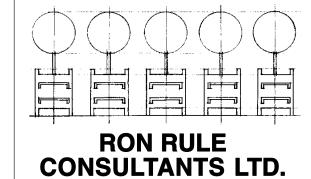
Scale: 1/8" = 1'-0"

previous

revisions.

Supercedes all



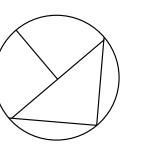


2221 Gordon Ave., West Vancouver, B.C., Canada, V7V 1W2 Tel: 604-926-1696 Fax: 604-926-1629

COPYRIGHT RESERVED
This plan and design are, and at all times remain the exclusive property of the landscape architect/designer and cannot be used or reproduced without written consent. Written dimensions shall have precedence over scaled dimensions. Contractors shall verify and be responsible for all dimensions and conditions on the job and this office shall be informed of any variations from the dimensions and conditions shown on the drawing.

Project:

# 4710 SOUTH PICCADILLY RD. WEST VANCOUVER



#### **GENERAL LANDSCAPING NOTES**

1. VERIFY ALL DIMENSIONS AND ELEVATIONS ON SITE BEFORE CONSTRUCTION. REPORT ANY DISCREPANCIES/OMISSIONS TO LANDSCAPE ARCHITECT.

2. LAYOUT TO BE APPROVED BEFORE CONSTRUCTION BY LANDSCAPE ARCHITECT. 3. MINIMUM STANDARDS OF ALL LANDSCAPE CONSTRUCTION TO MEET BCSLA/BCNTA STANDARDS.

4. ALL DRAINAGE TO BE AWAY FROM BUILDING, APPROX. 2% SLOPE.

5. ALL WALKWAYS AND PAVED AREAS TO BE SLOPED FOR DRAINAGE. APPROX. 2%.

6. ALL WALLS TO BE 8" IN THICKNESS UNLESS OTHERWISE SPECIFIED.

7. REMOVAL OF ANY TREES IS SUBJECT TO MUNICIPAL APPROVAL.

8. ALL DIMENSIONS AND ELEVATIONS SHOWN ARE IN FEET/INCHES.

9. PERIMETER OF ALL BUILDINGS TO BE BORDERED WITH A MINIMUM 12"+ WIDTH OF GRAVEL OVER APPROPRIATE FOUNDATION DRAINAGE.

#### **GENERAL PLANTING NOTES**

1. PLANTS IN THIS PLANT LIST ARE SPECIFIED ACCORDING TO THE LANDSCAPE CANADA GUIDE SPECIFICATION FOR NURSERY STOCK AND THE BONTA STANDARD FOR CONTAINER GROWN PLANTS.

2. STAKE ALL TREES SECURLY.

3. MINIMUM SOIL DEPTHS TO BE: 6" IN LAWN AREAS; 8" IN GROUND COVER AREAS; 12" IN SHRUB AREAS; AND ONE CUBIC YARD PER

4. SCARIFY NEW SOIL INTO EXISTING SOIL.

5. ALL SOD IS TO BE UNNETTED. 6. ALL SPECIFIED PLANT MATERIAL IS NOT GUARANTEED TO BE TOTALLY WINTER HARDY.

DRAWING ISSUES:

 Design Concept 2. LCAC Revisions 3. LCAC Revisions

TREE ROOT BALL.

16 Aug 2011 20 Jan 2012

5 Dec 2012

LANDSCAPE **PLAN** 

Sheet:

**GRADING PLAN** 

Date: 11 Dec 2012 Rev: 1

Job No: 2011-20

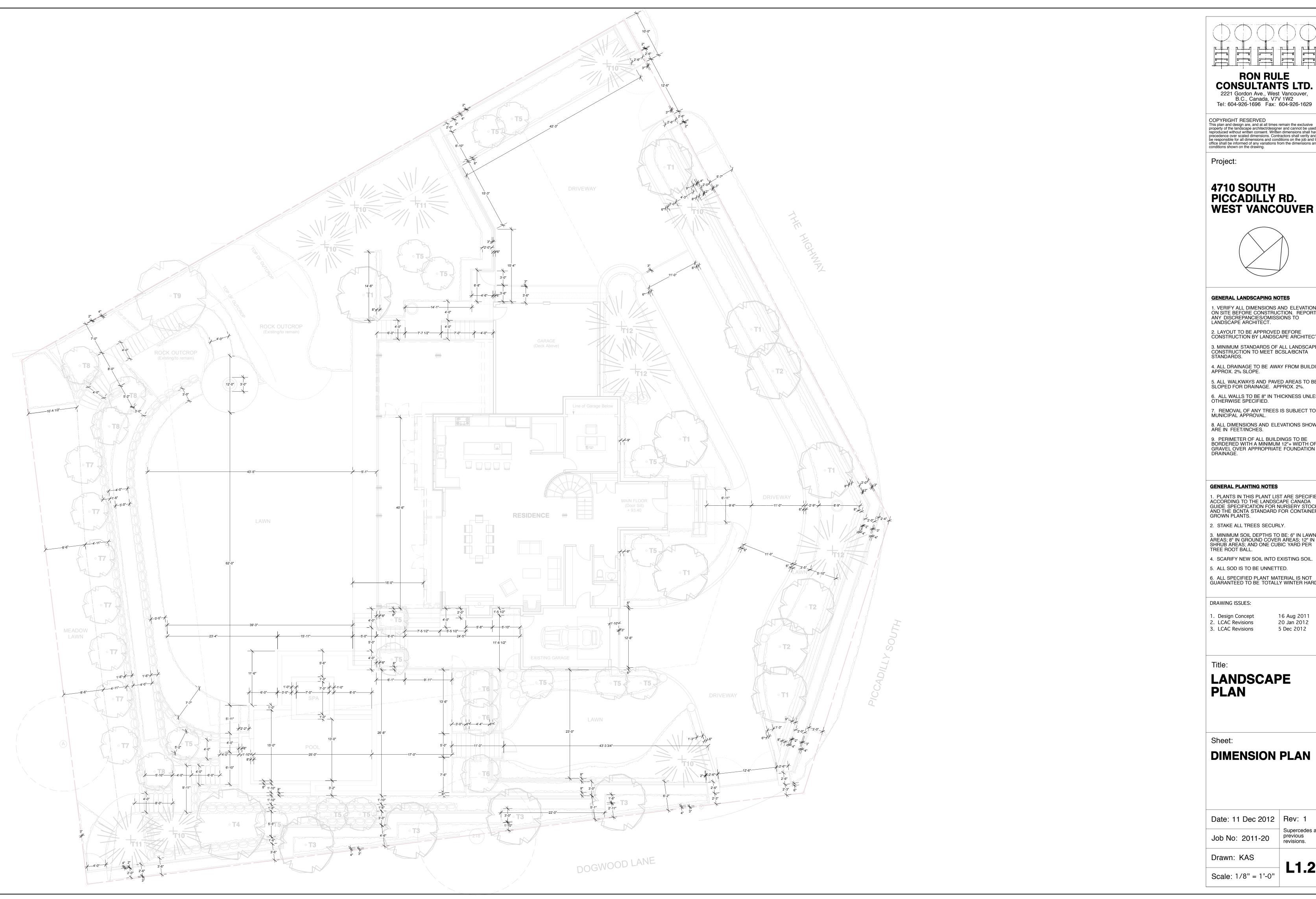
Drawn: KAS

Scale: 1/8" = 1'-0"

previous

revisions.

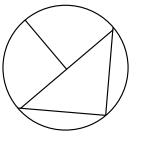
Supercedes all



2221 Gordon Ave., West Vancouver, B.C., Canada, V7V 1W2 Tel: 604-926-1696 Fax: 604-926-1629

COPYRIGHT RESERVED
This plan and design are, and at all times remain the exclusive property of the landscape architect/designer and cannot be used or reproduced without written consent. Written dimensions shall have precedence over scaled dimensions. Contractors shall verify and be responsible for all dimensions and conditions on the job and this office shall be informed of any variations from the dimensions and conditions shown on the drawing.

# 4710 SOUTH PICCADILLY RD. WEST VANCOUVER



#### **GENERAL LANDSCAPING NOTES**

1. VERIFY ALL DIMENSIONS AND ELEVATIONS ON SITE BEFORE CONSTRUCTION. REPORT ANY DISCREPANCIES/OMISSIONS TO LANDSCAPE ARCHITECT.

2. LAYOUT TO BE APPROVED BEFORE CONSTRUCTION BY LANDSCAPE ARCHITECT. 3. MINIMUM STANDARDS OF ALL LANDSCAPE CONSTRUCTION TO MEET BCSLA/BCNTA STANDARDS.

4. ALL DRAINAGE TO BE AWAY FROM BUILDING, APPROX. 2% SLOPE.

5. ALL WALKWAYS AND PAVED AREAS TO BE SLOPED FOR DRAINAGE. APPROX. 2%.

6. ALL WALLS TO BE 8" IN THICKNESS UNLESS OTHERWISE SPECIFIED.

7. REMOVAL OF ANY TREES IS SUBJECT TO MUNICIPAL APPROVAL.

8. ALL DIMENSIONS AND ELEVATIONS SHOWN ARE IN FEET/INCHES.

9. PERIMETER OF ALL BUILDINGS TO BE BORDERED WITH A MINIMUM 12"+ WIDTH OF GRAVEL OVER APPROPRIATE FOUNDATION DRAINAGE.

#### **GENERAL PLANTING NOTES**

1. PLANTS IN THIS PLANT LIST ARE SPECIFIED ACCORDING TO THE LANDSCAPE CANADA GUIDE SPECIFICATION FOR NURSERY STOCK AND THE BCNTA STANDARD FOR CONTAINER GROWN PLANTS.

2. STAKE ALL TREES SECURLY.

3. MINIMUM SOIL DEPTHS TO BE: 6" IN LAWN AREAS; 8" IN GROUND COVER AREAS; 12" IN SHRUB AREAS; AND ONE CUBIC YARD PER TREE ROOT BALL.

4. SCARIFY NEW SOIL INTO EXISTING SOIL.

5. ALL SOD IS TO BE UNNETTED.

6. ALL SPECIFIED PLANT MATERIAL IS NOT GUARANTEED TO BE TOTALLY WINTER HARDY.

DRAWING ISSUES:

1. Design Concept 2. LCAC Revisions 3. LCAC Revisions

16 Aug 2011 20 Jan 2012 5 Dec 2012

# LANDSCAPE PLAN

#### **DIMENSION PLAN**

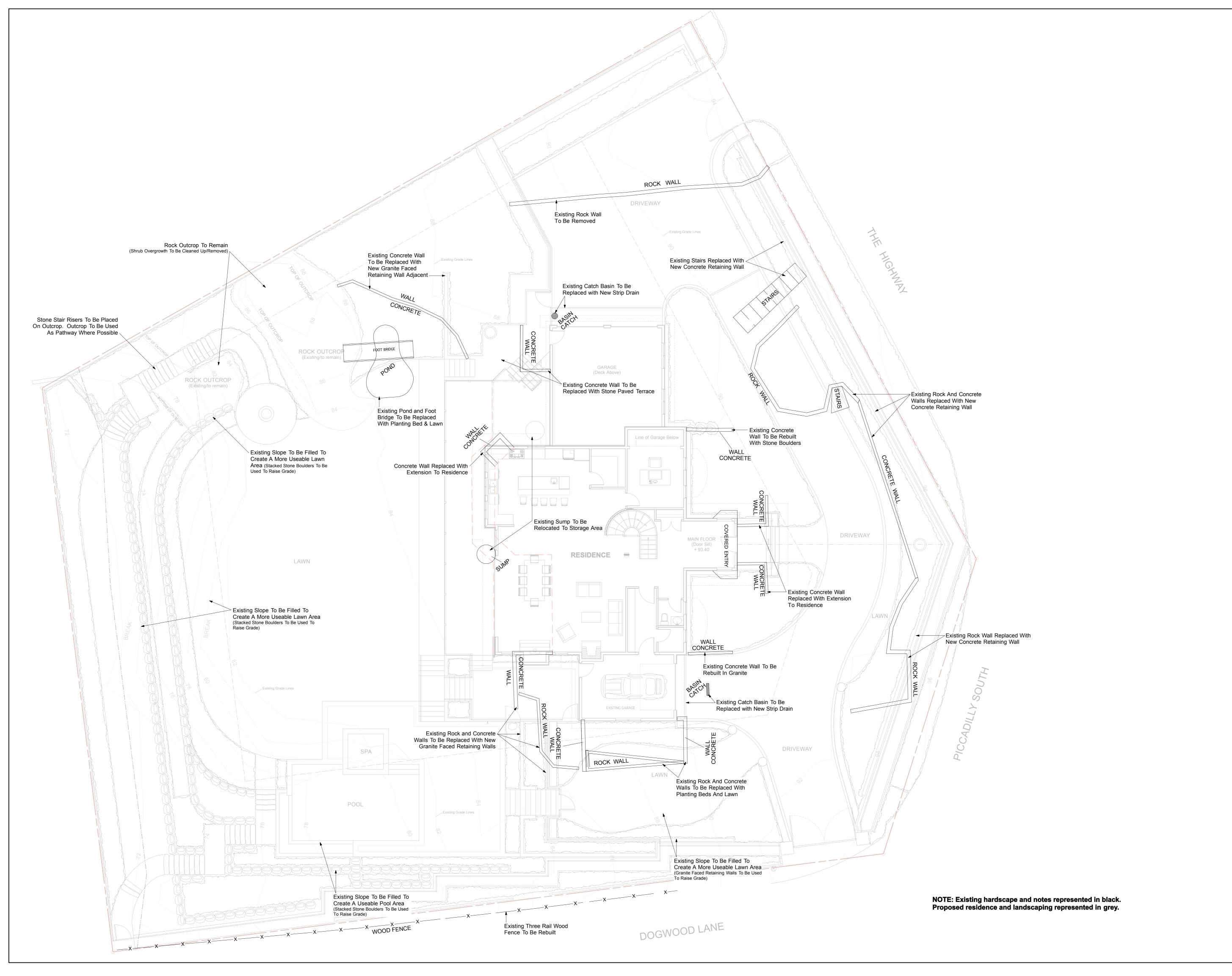
Date: 11 Dec 2012 Rev: 1

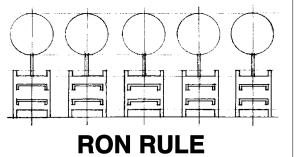
previous

Drawn: KAS

Supercedes all

revisions.



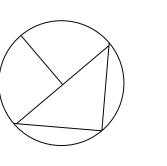


CONSULTANTS LTD. 2221 Gordon Ave., West Vancouver, B.C., Canada, V7V 1W2 Tel: 604-926-1696 Fax: 604-926-1629

COPYRIGHT RESERVED
This plan and design are, and at all times remain the exclusive property of the landscape architect/designer and cannot be used or reproduced without written consent. Written dimensions shall have precedence over scaled dimensions. Contractors shall verify and be responsible for all dimensions and conditions on the job and this office shall be informed of any variations from the dimensions and conditions shown on the drawing.

Project:

### 4710 SOUTH PICCADILLY RD. **WEST VANCOUVER**



#### **GENERAL LANDSCAPING NOTES**

1. VERIFY ALL DIMENSIONS AND ELEVATIONS ON SITE BEFORE CONSTRUCTION. REPORT ANY DISCREPANCIES/OMISSIONS TO LANDSCAPE ARCHITECT.

2. LAYOUT TO BE APPROVED BEFORE CONSTRUCTION BY LANDSCAPE ARCHITECT. 3. MINIMUM STANDARDS OF ALL LANDSCAPE CONSTRUCTION TO MEET BCSLA/BCNTA STANDARDS.

4. ALL DRAINAGE TO BE AWAY FROM BUILDING, APPROX. 2% SLOPE. 5. ALL WALKWAYS AND PAVED AREAS TO BE

SLOPED FOR DRAINAGE. APPROX. 2%.

6. ALL WALLS TO BE 8" IN THICKNESS UNLESS OTHERWISE SPECIFIED.

7. REMOVAL OF ANY TREES IS SUBJECT TO MUNICIPAL APPROVAL. 8. ALL DIMENSIONS AND ELEVATIONS SHOWN ARE IN FEET/INCHES.

9. PERIMETER OF ALL BUILDINGS TO BE BORDERED WITH A MINIMUM 12"+ WIDTH OF GRAVEL OVER APPROPRIATE FOUNDATION DRAINAGE.

#### **GENERAL PLANTING NOTES**

1. PLANTS IN THIS PLANT LIST ARE SPECIFIED ACCORDING TO THE LANDSCAPE CANADA
GUIDE SPECIFICATION FOR NURSERY STOCK
AND THE BCNTA STANDARD FOR CONTAINER GROWN PLANTS.

2. STAKE ALL TREES SECURLY. 3. MINIMUM SOIL DEPTHS TO BE: 6" IN LAWN AREAS; 8" IN GROUND COVER AREAS; 12" IN SHRUB AREAS; AND ONE CUBIC YARD PER TREE ROOT BALL.

4. SCARIFY NEW SOIL INTO EXISTING SOIL. 5. ALL SOD IS TO BE UNNETTED.

6. ALL SPECIFIED PLANT MATERIAL IS NOT GUARANTEED TO BE TOTALLY WINTER HARDY.

DRAWING ISSUES:

1. Design Concept 2. LCAC Revisions

16 Aug 2011 20 Jan 2012

Title:

#### LANDSCAPE **PLAN**

Sheet:


### EXISTING CONDITIONS **PLAN**

Date: 23 Jan 2012	Rev:
Job No: 2011-20	Supercedes all previous revisions.

Drawn: KAS

Scale: 1/8" = 1'-0"


L1.3



DOGWOOD LANE ENTRY (From Piccadilly South Road)




DOGWOOD LANE DRIVEWAY ENTRY (Proposed New Driveway & Garden Areas)



EAST REAR YARD OF RESIDENCE - North Edge (Proposed Pool Location)



CORNER OF PICCADILLY SOUTH ROAD AND THE HIGHWAY



NORTHEAST SIDE YARD OF RESIDENCE (Proposed Upper Lawn Area)



EAST REAR YARD OF RESIDENCE - Centre (Proposed Lawn Area)



THE HIGHWAY ENTRY



SOUTHWEST ENTRY OF RESIDENCE (Proposed New Driveway & Garden Areas)



EAST LOWER YARD AREA - Facing South (Proposed Orchard Area)

### RON RULE CONSULTANTS LTD.

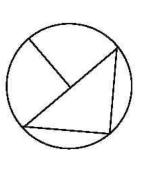
2221 Gordon Ave., West Vancouver, B.C., Canada, V7V 1W2 Tel: 604-926-1696 Fax: 604-926-1629

COPYRIGHT RESERVED

This plan and design are, and at all times remain the exclusive property of the landscape architect/designer and cannot be used or reproduced without written consent. Written dimensions shall have precedence over scaled dimensions. Contractors shall verify and be responsible for all dimensions and conditions on the job and this office shall be informed of any variations from the dimensions and conditions shown on the drawing.

Project:

#### 4710 SOUTH PICCADILLY RD. WEST VANCOUVER



#### GENERAL LANDSCAPING NOTES

1. VERIFY ALL DIMENSIONS AND ELEVATIONS ON SITE BEFORE CONSTRUCTION. REPORT ANY DISCREPANCIES/OMISSIONS TO LANDSCAPE ARCHITECT.

2. LAYOUT TO BE APPROVED BEFORE CONSTRUCTION BY LANDSCAPE ARCHITECT.

3. MINIMUM STANDARDS OF ALL LANDSCAPE CONSTRUCTION TO MEET BCSLA/BCNTA STANDARDS.

4. ALL DRAINAGE TO BE AWAY FROM BUILDING, APPROX. 2% SLOPE.

5. ALL WALKWAYS AND PAVED AREAS TO BE SLOPED FOR DRAINAGE. APPROX. 2%.

6. ALL WALLS TO BE 8" IN THICKNESS UNLESS OTHERWISE SPECIFIED.
 7. REMOVAL OF ANY TREES IS SUBJECT TO MUNICIPAL APPROVAL.

8. ALL DIMENSIONS AND ELEVATIONS SHOWN ARE IN FEET/INCHES.

9. PERIMETER OF ALL BUILDINGS TO BE BORDERED WITH A MINIMUM 12"+ WIDTH OF GRAVEL OVER APPROPRIATE FOUNDATION DRAINAGE.

#### GENERAL PLANTING NOTES

1. PLANTS IN THIS PLANT LIST ARE SPECIFIED ACCORDING TO THE LANDSCAPE CANADA GUIDE SPECIFICATION FOR NURSERY STOCK AND THE BCNTA STANDARD FOR CONTAINER GROWN PLANTS.

2. STAKE ALL TREES SECURLY.

3. MINIMUM SOIL DEPTHS TO BE: 6" IN LAWN AREAS; 8" IN GROUND COVER AREAS; 12" IN SHRUB AREAS; AND ONE CUBIC YARD PER TREE ROOT BALL.

4. SCARIFY NEW SOIL INTO EXISTING SOIL.

6. ALL SPECIFIED PLANT MATERIAL IS NOT GUARANTEED TO BE TOTALLY WINTER HARDY.

5. ALL SOD IS TO BE UNNETTED.

DRAWING ISSUES:

Design Concept
 LCAC Revisions

16 Aug 2011 20 Jan 2012

#### LANDSCAPE PLAN

Sheet:

#### EXISTING CONDITIONS IMAGES

Date: 23 Jan 2012	Rev:
Job No: 2011-20	Supercedes previous revisions.

Drawn: KAS

Scale: 1/8" = 1'-0"

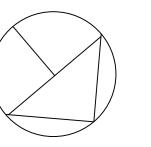
L1.4



### CONSULTANTS LTD.

2221 Gordon Ave., West Vancouver, B.C., Canada, V7V 1W2 Tel: 604-926-1696 Fax: 604-926-1629

COPYRIGHT RESERVED
This plan and design are, and at all times remain the exclusive property of the landscape architect/designer and cannot be used or reproduced without written consent. Written dimensions shall have precedence over scaled dimensions. Contractors shall verify and be responsible for all dimensions and conditions on the job and this office shall be informed of any variations from the dimensions and conditions shown on the drawing.



1. VERIFY ALL DIMENSIONS AND ELEVATIONS ON SITE BEFORE CONSTRUCTION. REPORT ANY DISCREPANCIES/OMISSIONS TO LANDSCAPE ARCHITECT.

9. PERIMETER OF ALL BUILDINGS TO BE BORDERED WITH A MINIMUM 12"+ WIDTH OF GRAVEL OVER APPROPRIATE FOUNDATION DRAINAGE.

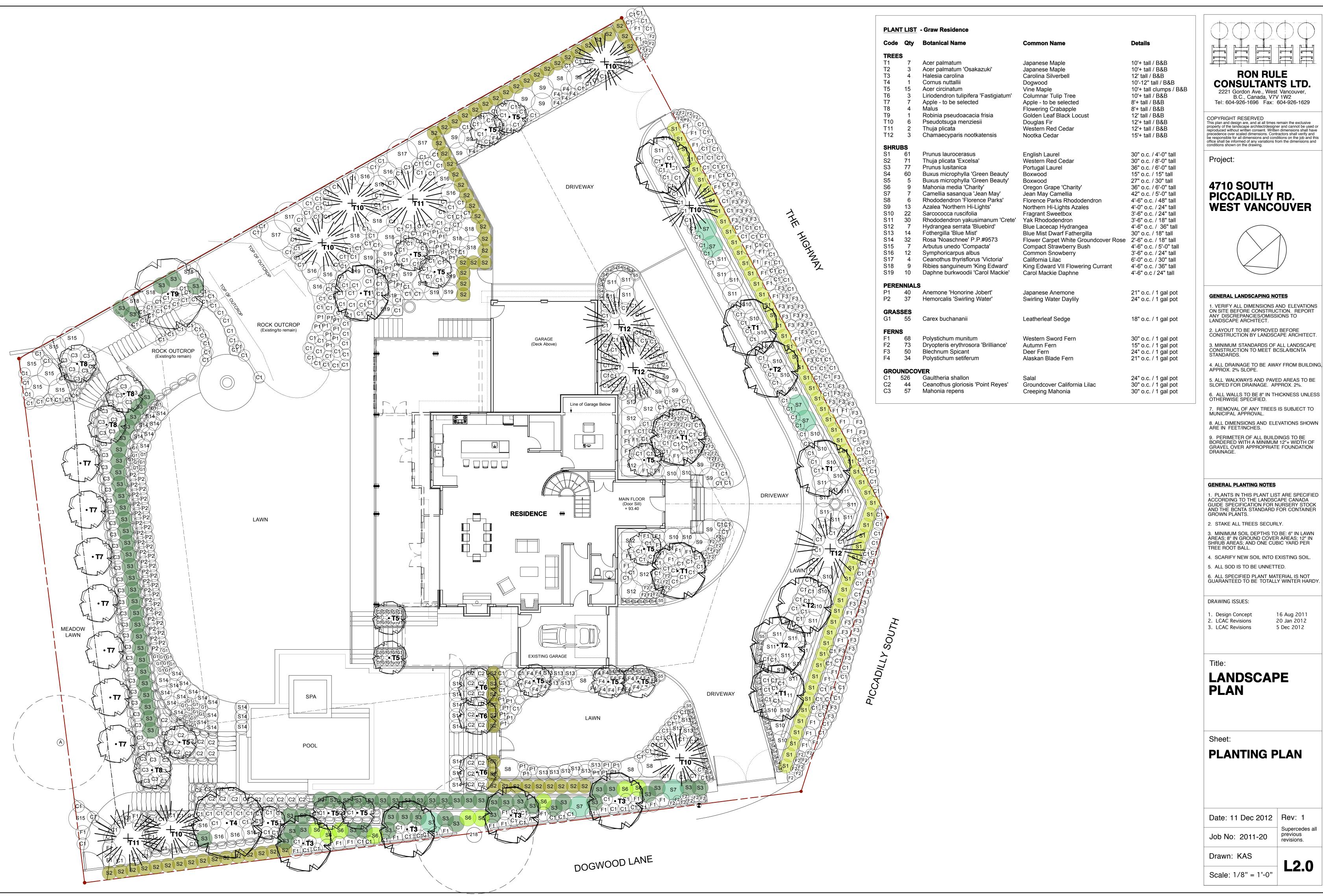
1. PLANTS IN THIS PLANT LIST ARE SPECIFIED ACCORDING TO THE LANDSCAPE CANADA GUIDE SPECIFICATION FOR NURSERY STOCK AND THE BCNTA STANDARD FOR CONTAINER GROWN PLANTS.

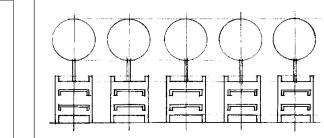
4. SCARIFY NEW SOIL INTO EXISTING SOIL.

16 Aug 2011 20 Jan 2012

## NEIGHBOURHOOD CONTEXT PLAN

Supercedes all



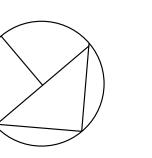


**RON RULE CONSULTANTS LTD.** 2221 Gordon Ave., West Vancouver, B.C., Canada, V7V 1W2 Tel: 604-926-1696 Fax: 604-926-1629

COPYRIGHT RESERVED This plan and design are, and at all times remain the exclusive property of the landscape architect/designer and cannot be used or reproduced without written consent. Written dimensions shall have precedence over scaled dimensions. Contractors shall verify and be responsible for all dimensions and conditions on the job and this office shall be informed of any variations from the dimensions and conditions shown on the drawing.

Project:

#### **4710 SOUTH** PICCADILLY RD. **WEST VANCOUVER**



#### **GENERAL LANDSCAPING NOTES**

1. VERIFY ALL DIMENSIONS AND ELEVATIONS ON SITE BEFORE CONSTRUCTION. REPORT ANY DISCREPANCIES/OMISSIONS TO LANDSCAPE ARCHITECT.

2. LAYOUT TO BE APPROVED BEFORE CONSTRUCTION BY LANDSCAPE ARCHITECT.

3. MINIMUM STANDARDS OF ALL LANDSCAPE CONSTRUCTION TO MEET BCSLA/BCNTA STANDARDS.

APPROX. 2% SLOPE.

5. ALL WALKWAYS AND PAVED AREAS TO BE SLOPED FOR DRAINAGE. APPROX. 2%. 6. ALL WALLS TO BE 8" IN THICKNESS UNLESS

OTHERWISE SPECIFIED. 7. REMOVAL OF ANY TREES IS SUBJECT TO

MUNICIPAL APPROVAL. 8. ALL DIMENSIONS AND ELEVATIONS SHOWN

ARE IN FEET/INCHES. 9. PERIMETER OF ALL BUILDINGS TO BE

BORDERED WITH A MINIMUM 12"+ WIDTH OF GRAVEL OVER APPROPRIATE FOUNDATION DRAINAGE.

#### **GENERAL PLANTING NOTES**

1. PLANTS IN THIS PLANT LIST ARE SPECIFIED ACCORDING TO THE LANDSCAPE CANADA GUIDE SPECIFICATION FOR NURSERY STOCK AND THE BUTTO STANDARD FOR CONTAINER GROWN PLANTS.

2. STAKE ALL TREES SECURLY.

3. MINIMUM SOIL DEPTHS TO BE: 6" IN LAWN AREAS; 8" IN GROUND COVER AREAS; 12" IN SHRUB AREAS; AND ONE CUBIC YARD PER

TREE ROOT BALL. 4. SCARIFY NEW SOIL INTO EXISTING SOIL.

5. ALL SOD IS TO BE UNNETTED.

6. ALL SPECIFIED PLANT MATERIAL IS NOT GUARANTEED TO BE TOTALLY WINTER HARDY.

DRAWING ISSUES:

1. Design Concept 2. LCAC Revisions 3. LCAC Revisions 16 Aug 2011 20 Jan 2012 5 Dec 2012

#### LANDSCAPE **PLAN**

Sheet:

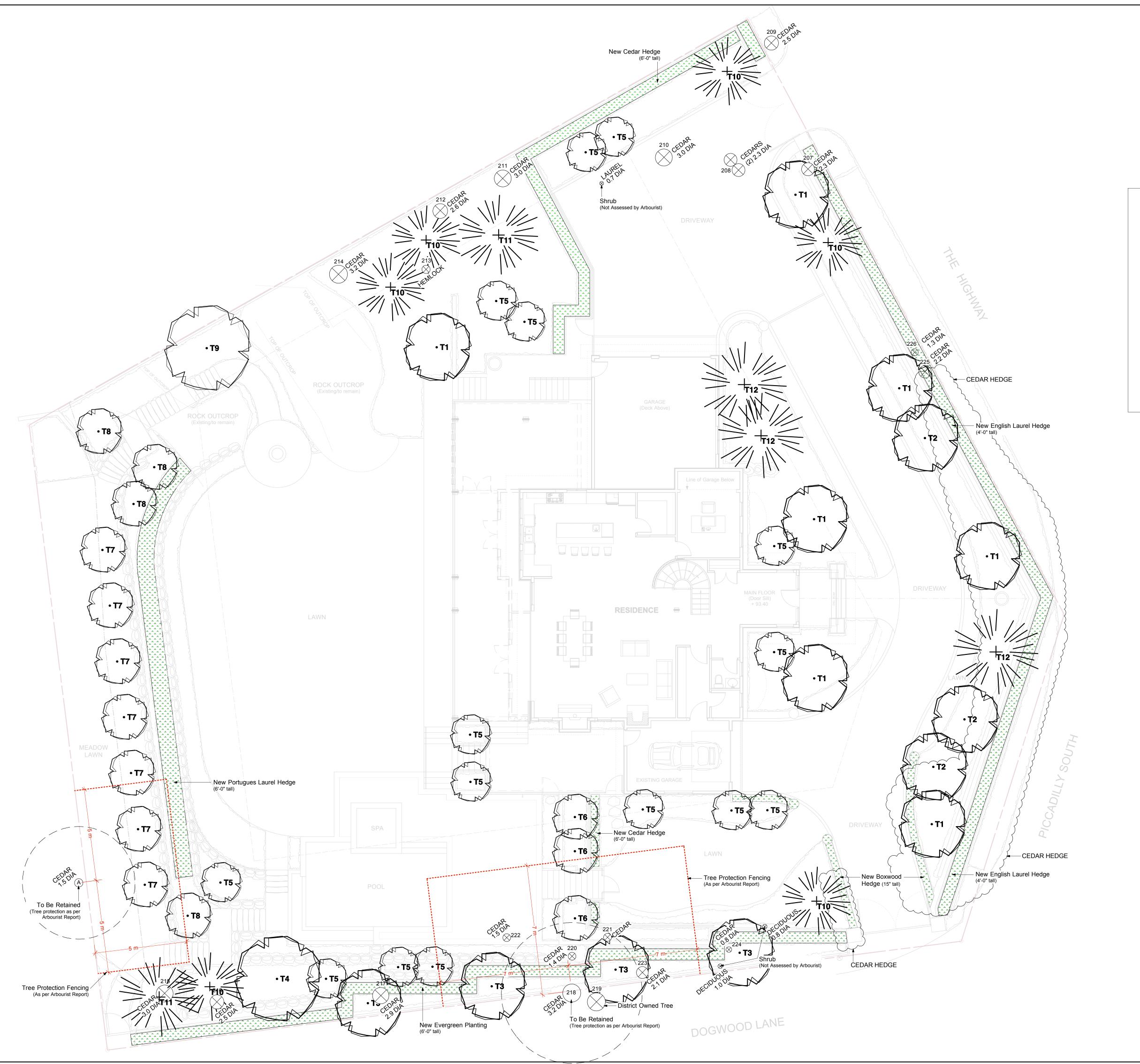
#### **PLANTING PLAN**

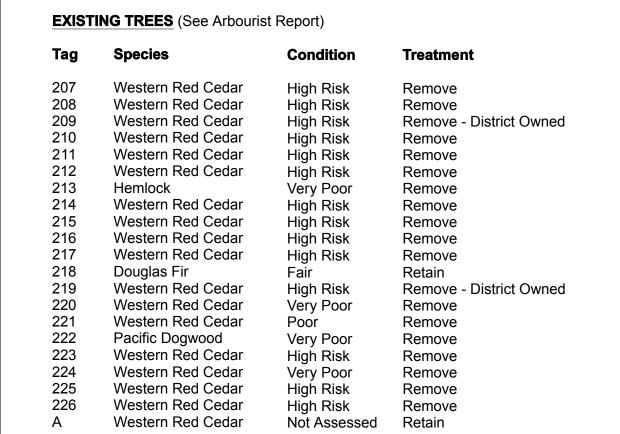
Date: 11 Dec 2012 | Rev: 1

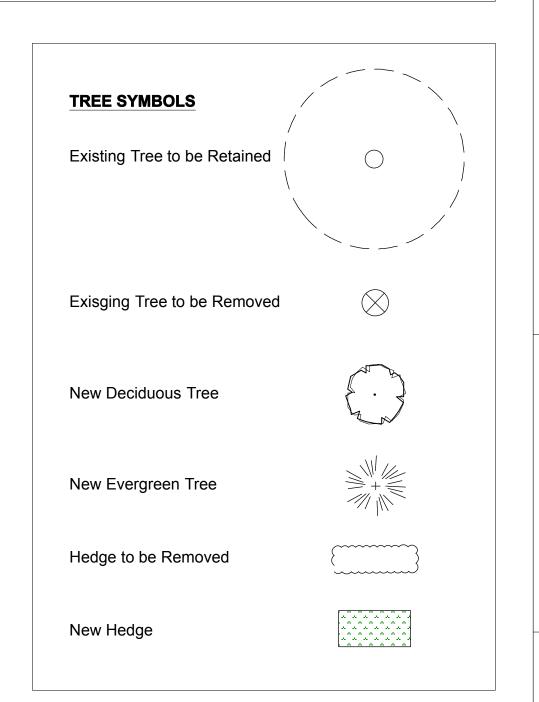
Supercedes all previous Job No: 2011-20 revisions.

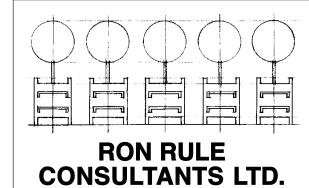
Drawn: KAS

Scale: 1/8" = 1'-0"







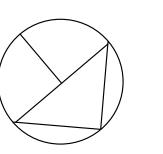


COPYRIGHT RESERVED
This plan and design are, and at all times remain the exclusive property of the landscape architect/designer and cannot be used or reproduced without written consent. Written dimensions shall have precedence over scaled dimensions. Contractors shall verify and be responsible for all dimensions and conditions on the job and this office shall be informed of any variations from the dimensions and conditions shown on the drawing.

2221 Gordon Ave., West Vancouver, B.C., Canada, V7V 1W2 Tel: 604-926-1696 Fax: 604-926-1629

Project:

# 4710 SOUTH PICCADILLY RD. WEST VANCOUVER



#### GENERAL LANDSCAPING NOTES

1. VERIFY ALL DIMENSIONS AND ELEVATIONS ON SITE BEFORE CONSTRUCTION. REPORT ANY DISCREPANCIES/OMISSIONS TO LANDSCAPE ARCHITECT.

2. LAYOUT TO BE APPROVED BEFORE CONSTRUCTION BY LANDSCAPE ARCHITECT.

3. MINIMUM STANDARDS OF ALL LANDSCAPE

3. MINIMUM STANDARDS OF ALL LANDSCAPE CONSTRUCTION TO MEET BCSLA/BCNTA STANDARDS.

4. ALL DRAINAGE TO BE AWAY FROM BUILDING, APPROX. 2% SLOPE.

5. ALL WALKWAYS AND PAVED AREAS TO BE SLOPED FOR DRAINAGE. APPROX. 2%.

6. ALL WALLS TO BE 8" IN THICKNESS UNLESS OTHERWISE SPECIFIED.7. REMOVAL OF ANY TREES IS SUBJECT TO MUNICIPAL APPROVAL.

UNICIPAL APPROVAL.

ALL DIMENSIONS AND ELEVATIONS SHOW

8. ALL DIMENSIONS AND ELEVATIONS SHOWN ARE IN FEET/INCHES.9. PERIMETER OF ALL BUILDINGS TO BE

9. PERIMETER OF ALL BUILDINGS TO BE BORDERED WITH A MINIMUM 12"+ WIDTH OF GRAVEL OVER APPROPRIATE FOUNDATION DRAINAGE.

#### GENERAL PLANTING NOTES

1. PLANTS IN THIS PLANT LIST ARE SPECIFIED ACCORDING TO THE LANDSCAPE CANADA GUIDE SPECIFICATION FOR NURSERY STOCK AND THE BONTA STANDARD FOR CONTAINER

GROWN PLANTS.

STAKE ALL TREES SECURLY.
 MINIMUM SOIL DEPTHS TO BE: 6" IN LAWN AREAS; 8" IN GROUND COVER AREAS; 12" IN SHRUB AREAS; AND ONE CUBIC YARD PER TREE AREAS; AND ONE CUBIC YARD PER

TREE ROOT BALL.
4. SCARIFY NEW SOIL INTO EXISTING SOIL.

16 Aug 2011 20 Jan 2012

5 Dec 2012

5. ALL SOD IS TO BE UNNETTED.

6. ALL SPECIFIED PLANT MATERIAL IS NOT GUARANTEED TO BE TOTALLY WINTER HARDY.

DRAWING ISSUES:

Design Concept
 LCAC Revisions
 LCAC Revisions

### LANDSCAPE PLAN

Sheet:

#### **TREE PLAN**

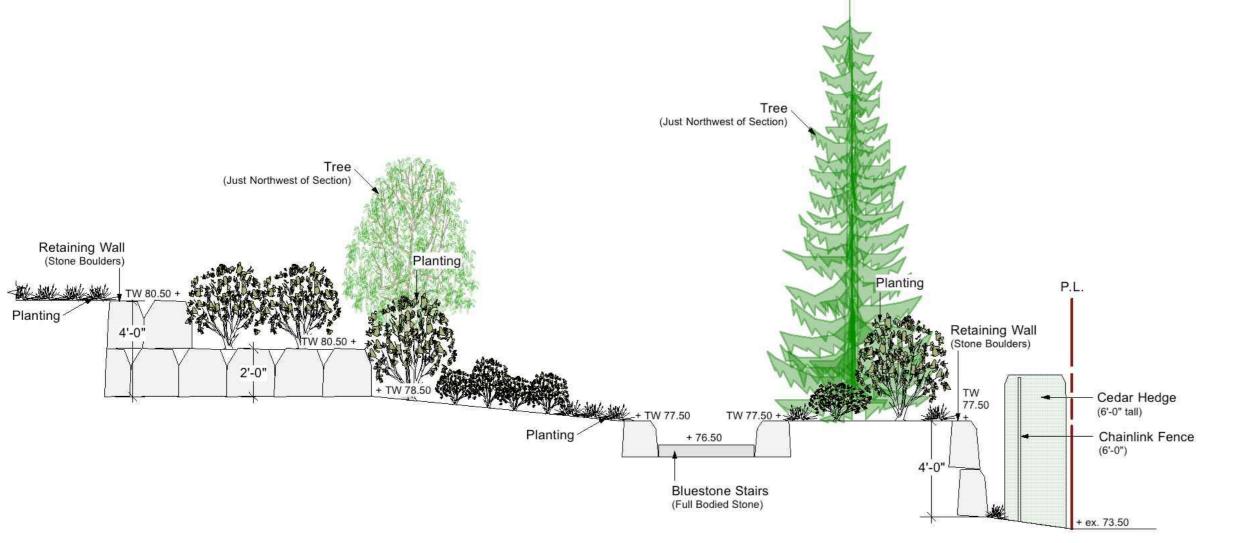
Date: 11 Dec 2012	Rev: 1
	Supercedes all

Job No: 2011-20 previous revisions.

Drawn: KAS

awii. NAS

Scale: 1/8" = 1'-0"



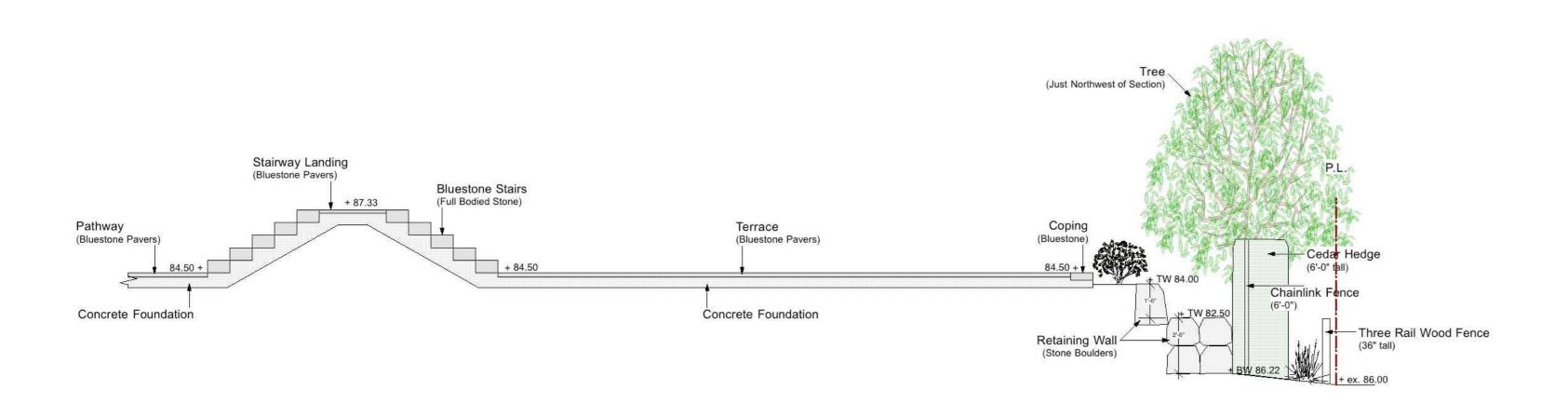
Section B-B1

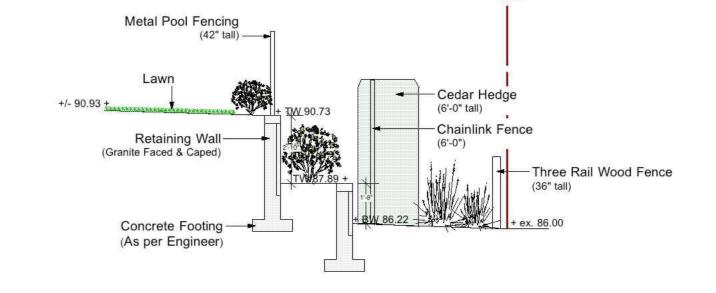
L3.1 Scale: 1/4" = 1'-0"

3.50

2 Section C-C1

L3.1 Scale: 1/4" = 1'-0"



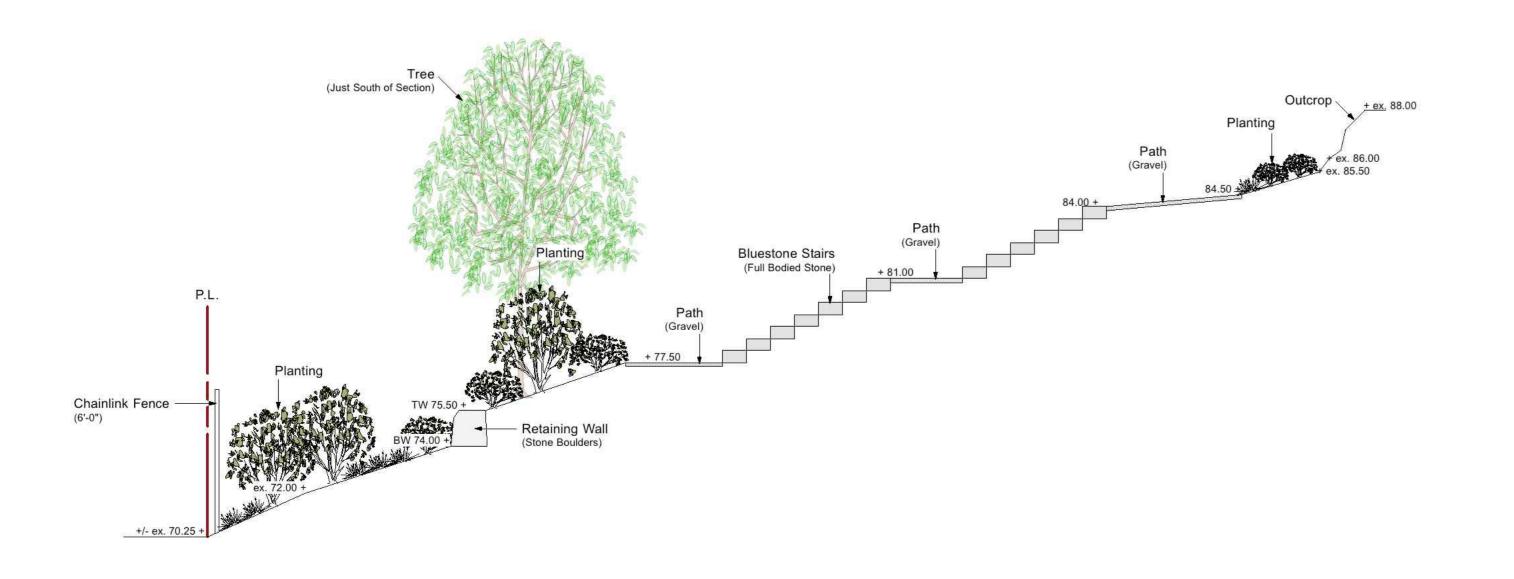


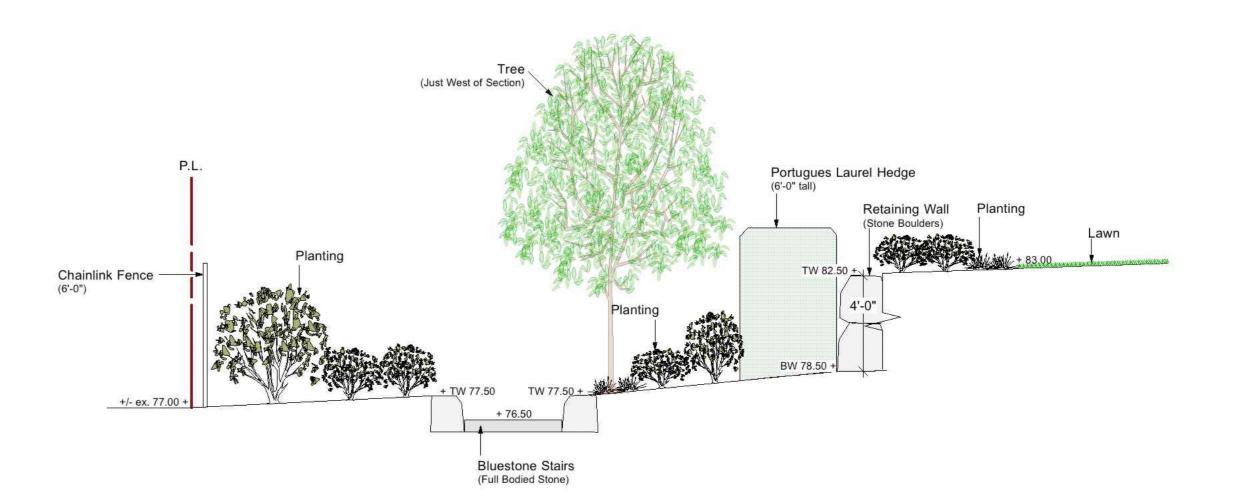
Cedar Hedge (6'-0" tall)

(6'-0")

Chainlink Fence

Section D-D1
Scale: 1/4" = 1'-0"
Scale: 1/4" = 1'-0"



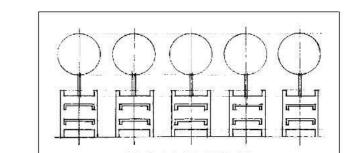


5 Section F-F1

L3.1 Scale: 1/4" = 1'-0"

6 Section G-G1 L3.1 Scale: 1/4" = 1'-0"

Bluestone Stairs (Full Bodied Stone)



#### RON RULE CONSULTANTS LTD.

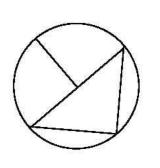
2221 Gordon Ave., West Vancouver, B.C., Canada, V7V 1W2 Tel: 604-926-1696 Fax: 604-926-1629

COPYRIGHT RESERVED

This plan and design are, and at all times remain the exclusive property of the landscape architect/designer and cannot be used or reproduced without written consent. Written dimensions shall have precedence over scaled dimensions. Contractors shall verify and be responsible for all dimensions and conditions on the job and this office shall be informed of any variations from the dimensions and conditions shown on the drawing.

Project:

#### 4710 SOUTH PICCADILLY RD. WEST VANCOUVER



#### GENERAL LANDSCAPING NOTES

1. VERIFY ALL DIMENSIONS AND ELEVATIONS ON SITE BEFORE CONSTRUCTION. REPORT ANY DISCREPANCIES/OMISSIONS TO LANDSCAPE ARCHITECT.

2. LAYOUT TO BE APPROVED BEFORE CONSTRUCTION BY LANDSCAPE ARCHITECT.

3. MINIMUM STANDARDS OF ALL LANDSCAPE CONSTRUCTION TO MEET BCSLA/BCNTA STANDARDS.

4. ALL DRAINAGE TO BE AWAY FROM BUILDING, APPROX. 2% SLOPE.

5. ALL WALKWAYS AND PAVED AREAS TO BE SLOPED FOR DRAINAGE. APPROX. 2%.6. ALL WALLS TO BE 8" IN THICKNESS UNLESS OTHERWISE SPECIFIED.

7. REMOVAL OF ANY TREES IS SUBJECT TO MUNICIPAL APPROVAL.

8. ALL DIMENSIONS AND ELEVATIONS SHOWN ARE IN FEET/INCHES.

9. PERIMETER OF ALL BUILDINGS TO BE BORDERED WITH A MINIMUM 12"+ WIDTH OF GRAVEL OVER APPROPRIATE FOUNDATION DRAINAGE.

#### GENERAL PLANTING NOTES

1. PLANTS IN THIS PLANT LIST ARE SPECIFIED ACCORDING TO THE LANDSCAPE CANADA GUIDE SPECIFICATION FOR NURSERY STOCK AND THE BCNTA STANDARD FOR CONTAINER GROWN PLANTS.

2. STAKE ALL TREES SECURLY.

3. MINIMUM SOIL DEPTHS TO BE: 6" IN LAWN AREAS; 8" IN GROUND COVER AREAS; 12" IN SHRUB AREAS; AND ONE CUBIC YARD PER TREE ROOT BALL.

4. SCARIFY NEW SOIL INTO EXISTING SOIL.

5. ALL SOD IS TO BE UNNETTED.

6. ALL SPECIFIED PLANT MATERIAL IS NOT GUARANTEED TO BE TOTALLY WINTER HARDY.

DRAWING ISSUES:

Design Concept
 LCAC Revisions

16 Aug 2011 20 Jan 2012

Title:

#### LANDSCAPE PLAN

Sheet:

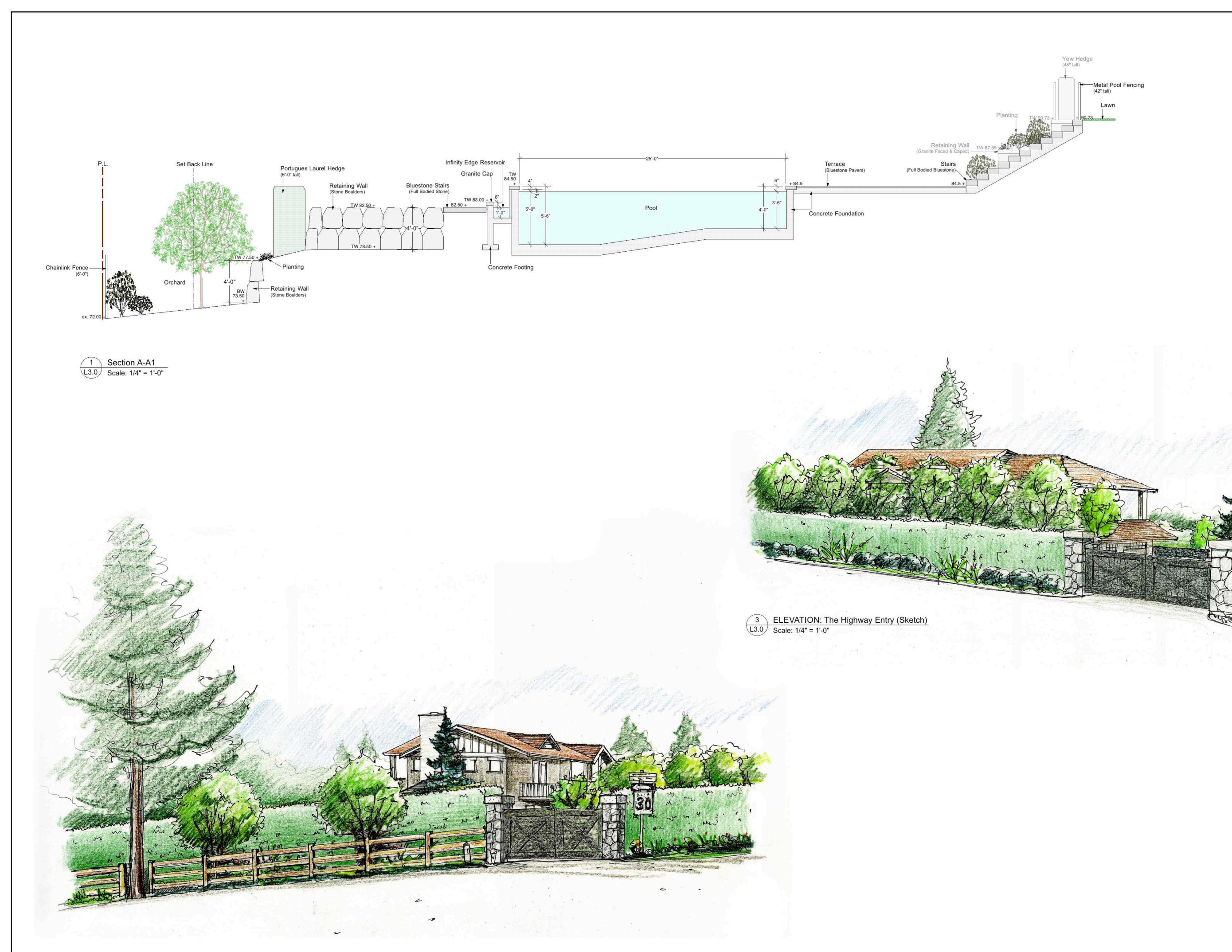
## SECTIONS & ELEVATIONS

Date: 23 Jan 2012	Rev:
Job No: 2011-20	Supercedes all previous revisions.

Drawn: KAS

Scale: As Noted

L3.1



2 ELEVATION: Dogwood Lane Entry (Sketch)
L3.0 Scale: 1/4" = 1'-0"

RON RULE CONSULTANTS LTD.

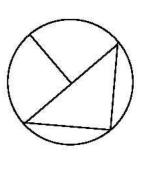
2221 Gordon Ave., West Vancouver, B.C., Canada, V7V 1W2 Tel: 604-926-1696 Fax: 604-926-1629

COPYRIGHT RESERVED

This plan and design are, and at all times remain the exclusive property of the landscape architect/designer and cannot be used or reproduced without written consent. Written dimensions shall have precedence over scaled dimensions. Contractors shall verify and be responsible for all dimensions and conditions on the job and this office shall be informed of any variations from the dimensions and conditions shown on the drawing.

Project:

#### 4710 SOUTH PICCADILLY RD. WEST VANCOUVER



#### GENERAL LANDSCAPING NOTES

1. VERIFY ALL DIMENSIONS AND ELEVATIONS ON SITE BEFORE CONSTRUCTION. REPORT ANY DISCREPANCIES/OMISSIONS TO LANDSCAPE ARCHITECT.

2. LAYOUT TO BE APPROVED BEFORE CONSTRUCTION BY LANDSCAPE ARCHITECT.

3. MINIMUM STANDARDS OF ALL LANDSCAPE CONSTRUCTION TO MEET BCSLA/BCNTA STANDARDS.

4. ALL DRAINAGE TO BE AWAY FROM BUILDING, APPROX. 2% SLOPE.

5. ALL WALKWAYS AND PAVED AREAS TO BE SLOPED FOR DRAINAGE. APPROX. 2%.6. ALL WALLS TO BE 8" IN THICKNESS UNLESS OTHERWISE SPECIFIED.

OTHERWISE SPECIFIED.

7. REMOVAL OF ANY TREES IS SUBJECT TO MUNICIPAL APPROVAL.

MUNICIPAL APPROVAL.

8. ALL DIMENSIONS AND ELEVATIONS SHOWN ARE IN FEET/INCHES.

9. PERIMETER OF ALL BUILDINGS TO BE BORDERED WITH A MINIMUM 12"+ WIDTH OF GRAVEL OVER APPROPRIATE FOUNDATION DRAINAGE.

#### GENERAL PLANTING NOTES

1. PLANTS IN THIS PLANT LIST ARE SPECIFIED ACCORDING TO THE LANDSCAPE CANADA GUIDE SPECIFICATION FOR NURSERY STOCK AND THE BCNTA STANDARD FOR CONTAINER GROWN PLANTS.

2. STAKE ALL TREES SECURLY.

3. MINIMUM SOIL DEPTHS TO BE: 6" IN LAWN AREAS; 8" IN GROUND COVER AREAS; 12" IN SHRUB AREAS; AND ONE CUBIC YARD PER TREE ROOT BALL.

4. SCARIFY NEW SOIL INTO EXISTING SOIL.5. ALL SOD IS TO BE UNNETTED.

6. ALL SPECIFIED PLANT MATERIAL IS NOT GUARANTEED TO BE TOTALLY WINTER HARDY.

DRAWING ISSUES:

Design Concept
 LCAC Revisions

Concept 16 Aug 2011 Revisions 20 Jan 2012

Title:

#### LANDSCAPE PLAN

Sheet:

## SECTIONS & ELEVATIONS

Date: 23 Jan 2012

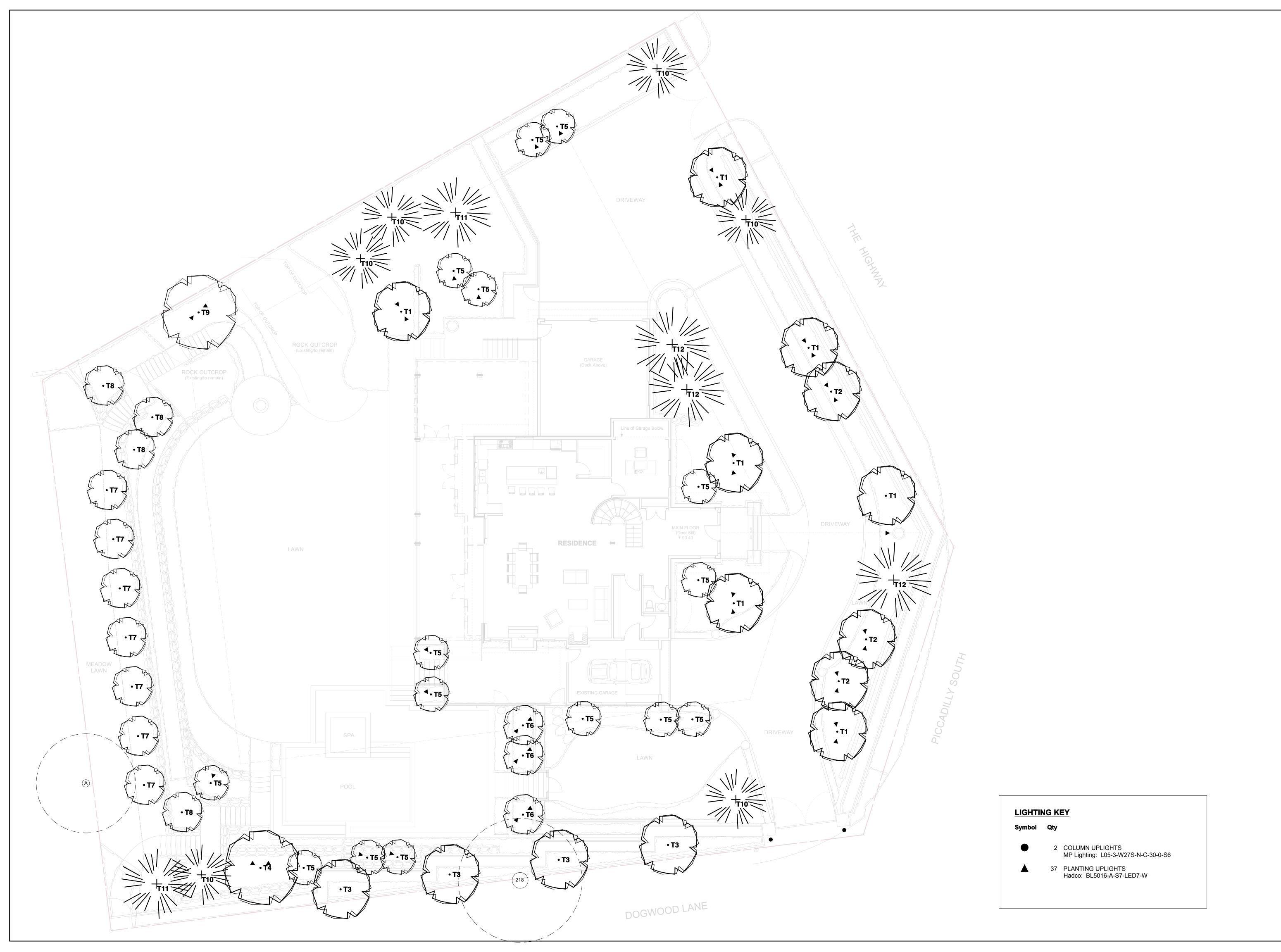
Job No: 2011-20

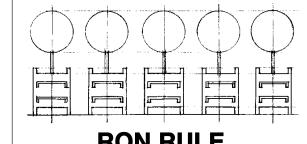
Drawn: KAS

Scale: As Noted

L3.0

previous revisions.



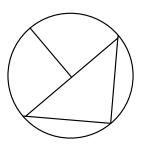


RON RULE CONSULTANTS LTD. 2221 Gordon Ave., West Vancouver, B.C., Canada, V7V 1W2 Tel: 604-926-1696 Fax: 604-926-1629

COPYRIGHT RESERVED
This plan and design are, and at all times remain the exclusive property of the landscape architect/designer and cannot be used or reproduced without written consent. Written dimensions shall have precedence over scaled dimensions. Contractors shall verify and be responsible for all dimensions and conditions on the job and this office shall be informed of any variations from the dimensions and conditions shown on the drawing.

Project:

# 4710 SOUTH PICCADILLY RD. WEST VANCOUVER



#### **GENERAL LANDSCAPING NOTES**

1. VERIFY ALL DIMENSIONS AND ELEVATIONS ON SITE BEFORE CONSTRUCTION. REPORT ANY DISCREPANCIES/OMISSIONS TO LANDSCAPE ARCHITECT.

2. LAYOUT TO BE APPROVED BEFORE CONSTRUCTION BY LANDSCAPE ARCHITECT. 3. MINIMUM STANDARDS OF ALL LANDSCAPE CONSTRUCTION TO MEET BCSLA/BCNTA STANDARDS.

4. ALL DRAINAGE TO BE AWAY FROM BUILDING, APPROX. 2% SLOPE.

5. ALL WALKWAYS AND PAVED AREAS TO BE SLOPED FOR DRAINAGE. APPROX. 2%. 6. ALL WALLS TO BE 8" IN THICKNESS UNLESS OTHERWISE SPECIFIED.

7. REMOVAL OF ANY TREES IS SUBJECT TO MUNICIPAL APPROVAL.

8. ALL DIMENSIONS AND ELEVATIONS SHOWN ARE IN FEET/INCHES.

9. PERIMETER OF ALL BUILDINGS TO BE BORDERED WITH A MINIMUM 12"+ WIDTH OF GRAVEL OVER APPROPRIATE FOUNDATION DRAINAGE.

#### **GENERAL PLANTING NOTES**

1. PLANTS IN THIS PLANT LIST ARE SPECIFIED ACCORDING TO THE LANDSCAPE CANADA GUIDE SPECIFICATION FOR NURSERY STOCK AND THE BCNTA STANDARD FOR CONTAINER GROWN PLANTS.

2. STAKE ALL TREES SECURLY.

3. MINIMUM SOIL DEPTHS TO BE: 6" IN LAWN AREAS; 8" IN GROUND COVER AREAS; 12" IN SHRUB AREAS; AND ONE CUBIC YARD PER TREE ROOT BALL.

4. SCARIFY NEW SOIL INTO EXISTING SOIL. 5. ALL SOD IS TO BE UNNETTED.

6. ALL SPECIFIED PLANT MATERIAL IS NOT GUARANTEED TO BE TOTALLY WINTER HARDY.

DRAWING ISSUES:

1. Design Concept 2. LCAC Revisions 3. LCAC Revisions

16 Aug 2011 20 Jan 2012 5 Dec 2012

## LANDSCAPE PLAN

Sheet:

#### **LIGHTING PLAN**

Date: 11 Dec 2012 Rev: 1

Supercedes all Job No: 2011-20 previous

Drawn: KAS

Scale: 1/8" = 1'-0"

revisions.